Waste Water Treatment Works Mapping.

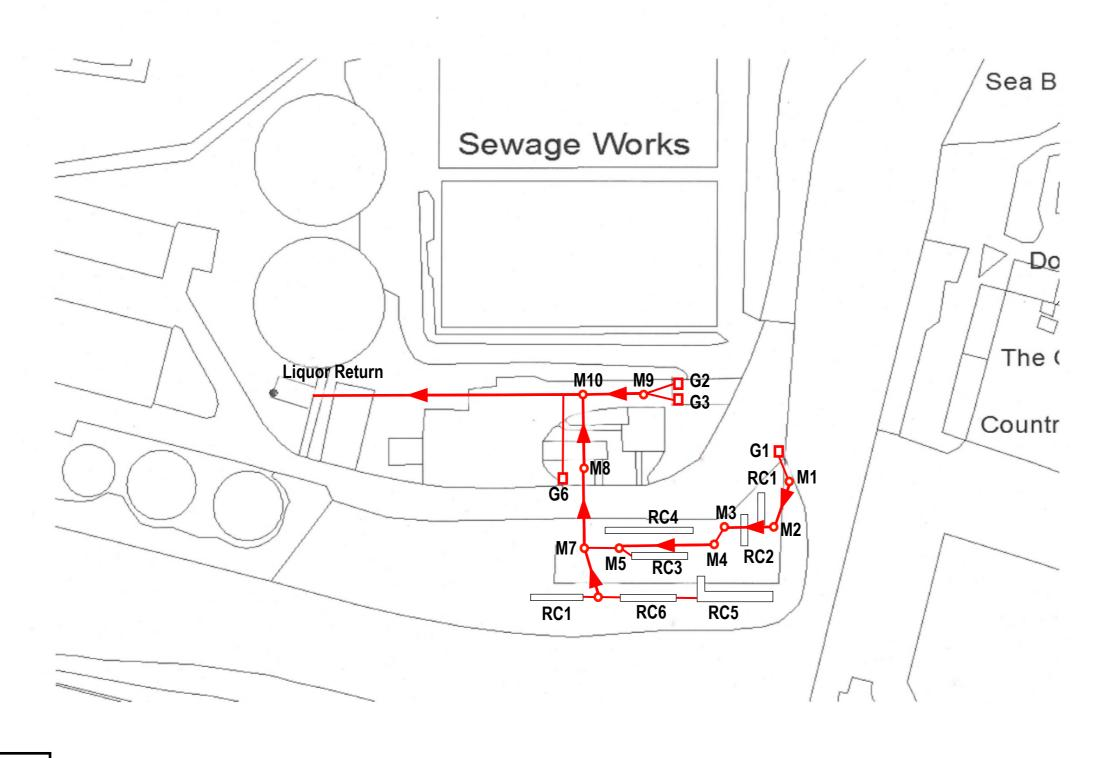
NZ9058808795

Date of survey : 01/11/19

Drawn by : J.Slicer

Reference: SAI00163057

Site Drainage Contained





Plan 1 of 2

Notes.



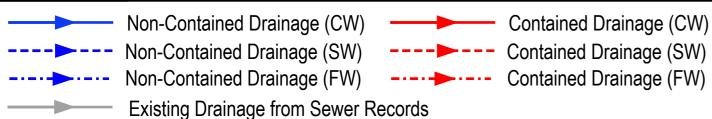
Working on behalf of





Site plan key

Site: Whitby STW



- O Manhole
- □ Gully
- Drainage Capped

Node point

Outfall

Waste Water Treatment Works Mapping.

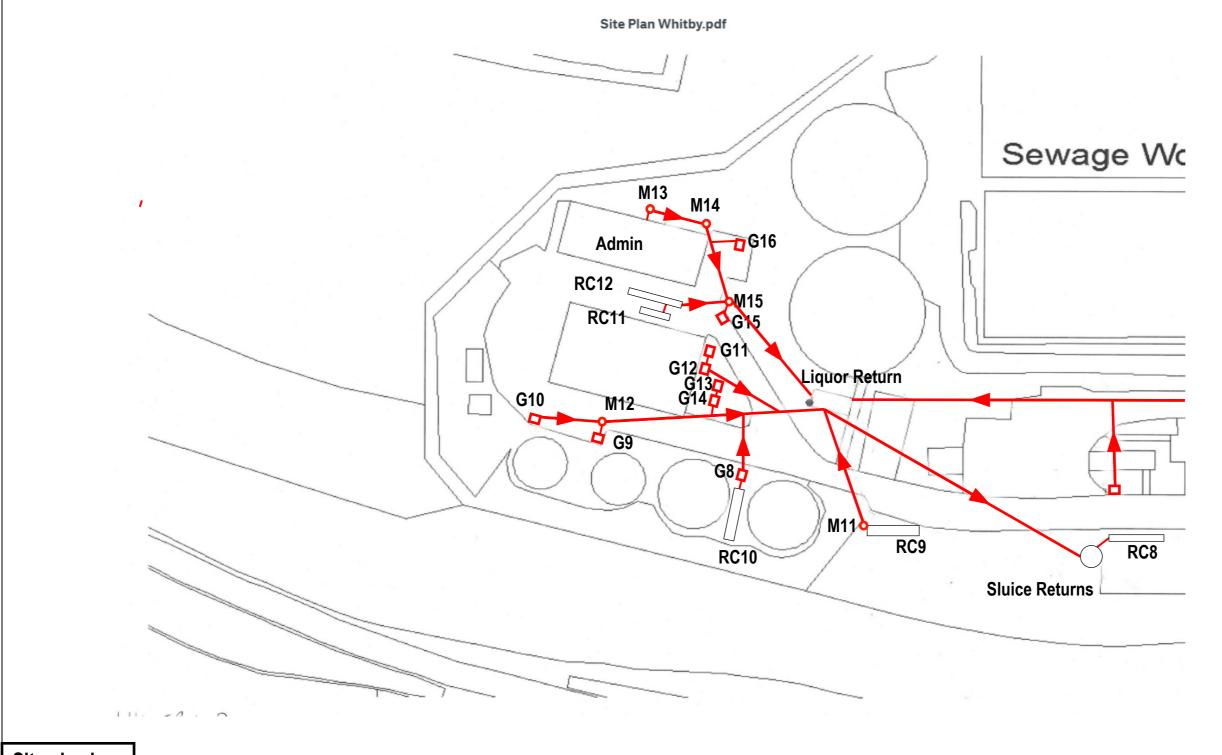
NZ9058808795

Date of survey : 01/11/19

Drawn by : J.Slicer

Reference: SAI00163057

Site Drainage Contained





Plan 2 of 2

Notes.



Working on behalf of





Site plan key

Site: Whitby STW

Non-Contained Drainage (CW)

Non-Contained Drainage (SW)

Non-Contained Drainage (FW)

Non-Contained Drainage (FW)

Existing Drainage from Sewer Records

Contained Drainage (SW)

Contained Drainage (FW)

O Manhole

□ Gully

Node point

Drainage Capped

Outfall