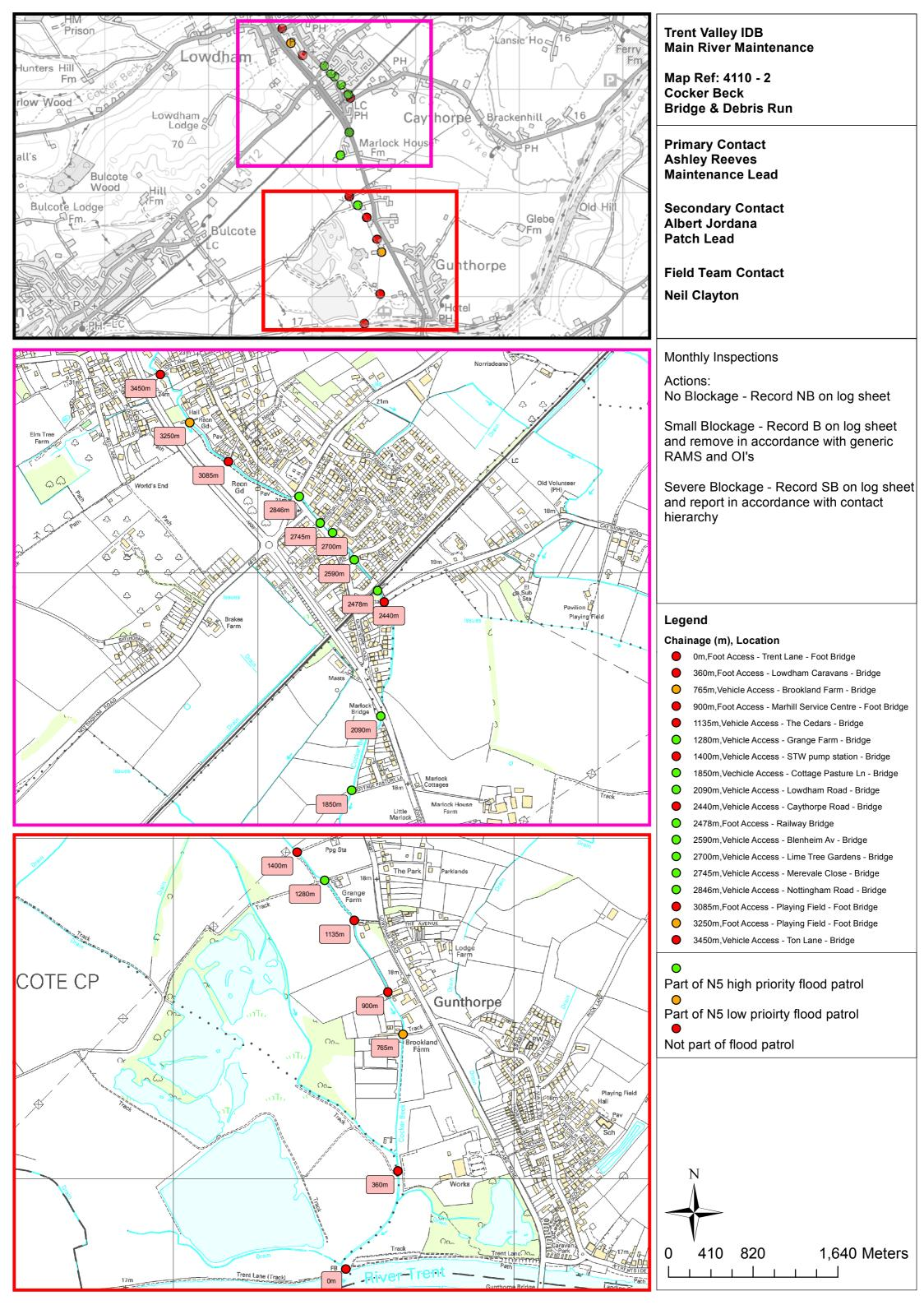


© Environment Agency copyright and / or database rights 2015. All rights reserved. © Crown Copyright and database right. All rights reserved. Environment Agency, 100024198, 2015.



Map Ref: 4110 - 2 Cocker Beck Bridge & Debris Run						
	NB					
Blockag	В					
Severe b	SB					
Chainage	Inspection #1 April	Inspection #2 May	Inspection #3 June	Inspection #4 July		
0						
Trent Lane						
360						
Lowdham Caravans						
765						
Brookland Farm						
900						
Marhill Service Centre						
1135						
The Cedars						
1280						
Grange Farm						
1400 STW pump station						
STW pump station 1850						
Cottage Pasture Lane						
2090						
Lowdham Road						
2440	1					
Caythorpe Road						
2478						
Railway Bridge						
2590						
Belnheim Avenue						
2700						
Lime Tree Gardens						
2745						
Merevale Close						
2846						
Nottingham Road						
3085						
Playing Field Foot Bridge						
3250						
Playing Field Foot Bridge						
3450 Tan Lana						
Ton Lane						


Map Ref: 4110 - 2 Cocker Beck Bridge & Debris Run						
	NB					
Blockage	В					
Severe b	SB					
Chainage	Inspection #5 August	Inspection #6 September	Inspection #7 October	Inspection #8 November		
0						
Trent Lane						
360						
Lowdham Caravans						
765						
Brookland Farm						
900						
Marhill Service Centre						
1135						
The Cedars						
1280 Orongo Form						
Grange Farm 1400						
STW pump station						
1850						
Cottage Pasture Lane						
2090						
Lowdham Road						
2440						
Caythorpe Road						
2478						
Railway Bridge						
2590						
Belnheim Avenue						
2700						
Lime Tree Gardens						
2745						
Merevale Close						
2846						
Nottingham Road						
3085 Diaving Field Foot Bridge						
Playing Field Foot Bridge 3250						
Playing Field Foot Bridge						
3450						
Ton Lane						

Map Ref: 4110 - 2 Cocker Beck Bridge & Debris Run						
	NB					
Blockag	В					
Severe b	SB					
Chainage	Inspection #9 December	Inspection #10 January	Inspection #11 February	Inspection #12 March		
0						
Trent Lane						
360						
Lowdham Caravans						
765						
Brookland Farm						
900						
Marhill Service Centre						
1135						
The Cedars						
1280						
Grange Farm						
1400						
STW pump station						
1850						
Cottage Pasture Lane						
2090						
Lowdham Road						
2440						
Caythorpe Road						
2478						
Railway Bridge						
2590						
Belnheim Avenue						
2700						
Lime Tree Gardens						
2745						
Merevale Close						
2846						
Nottingham Road						
3085						
Playing Field Foot Bridge						
3250						
Playing Field Foot Bridge						
3450						
Ton Lane						

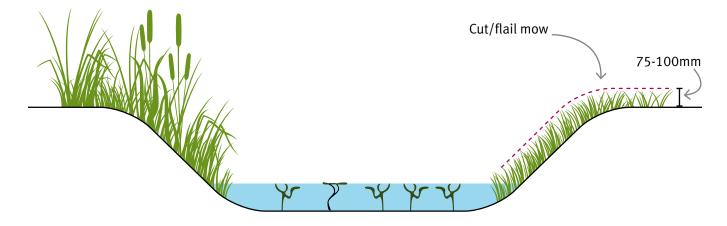
Section 1: Maintain Conveyance



M4 Grass control



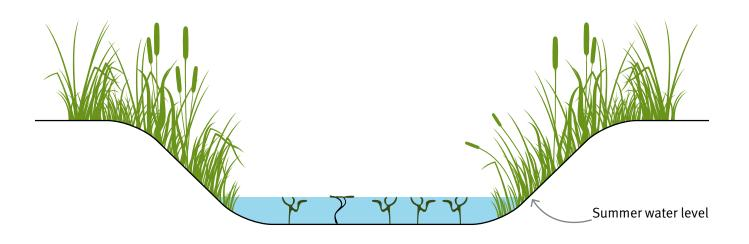
Maintenance this side only



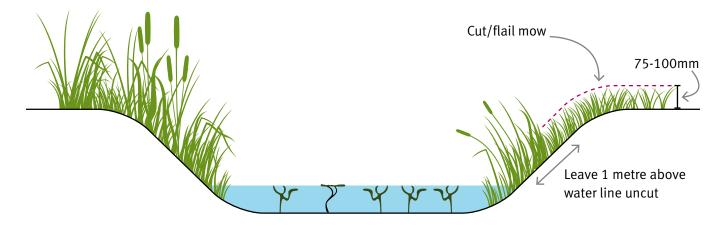
Section 1: Maintain Conveyance



M5 Grass control

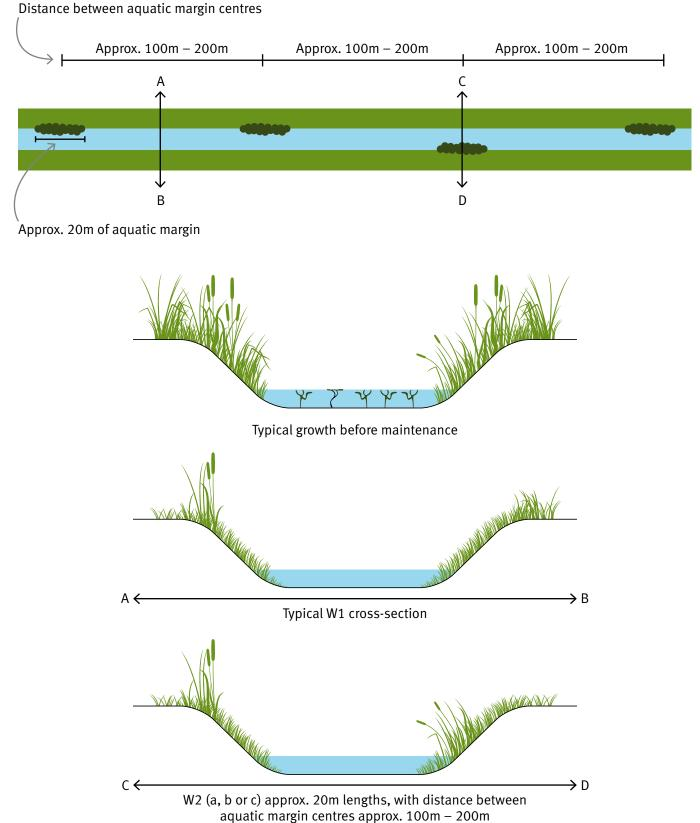


Annual maintenance this side only





W4 Weed control

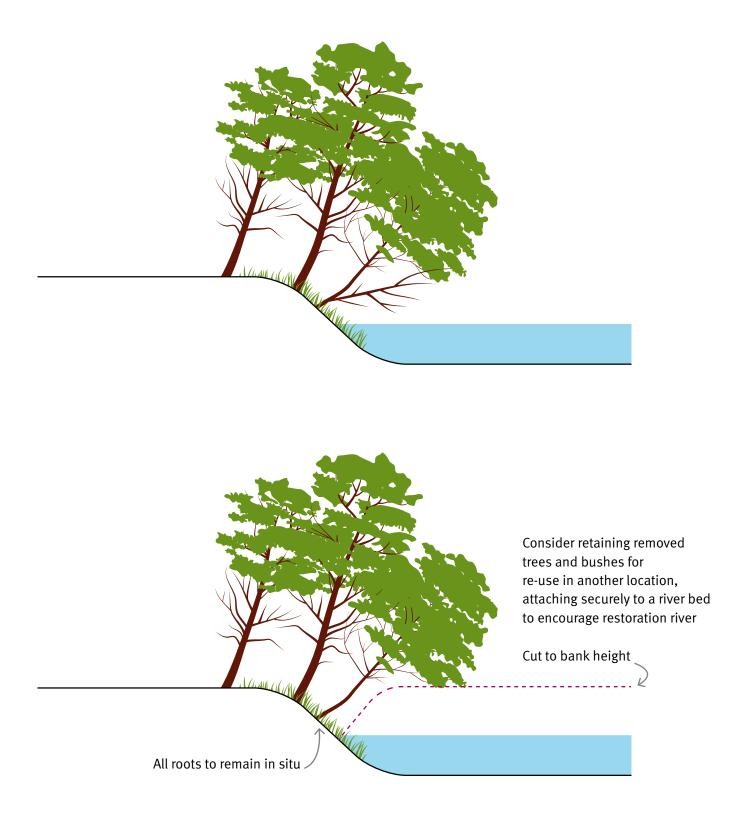


Maintain short lengths of approx. 20m of aquatic margin on alternating sides



TB3 Tree and bush management

Tree and bush work can usually be undertaken between September and Mid-February, unless nesting birds are present.



ME2 Mowing Raised Banks

